





Informing the Local Plan Review


Chris Paterson – Planning Policy Lead



### Context

 Local Plan Review initiated in <u>Dec 22</u>





South Downs


Focused review





Work is underway





### Your role in the Local Plan Review



Collaborative Plan Making



Neighbourhood Plans

Roughly one third of SDNPA parishes prepared one Quarter of all SDNP parishes with adopted NDP Resource intensive (SDNPA & Town and Parish Councils) Appetite for Review


 Engagement in lead up to formal consultation (Reg 18)



## Supporting Neighbourhood Plans

South Downs
National Park Authority

- Resourcing support
- Input at statutory stages only
- Government Funding
- Funding for Neighbourhood Plan Groups
- THE ALTERNATIVE (Neighbourhood Priorities Statements)








## Neighbourhood Priorities Statements

South Downs
National Park Authority

- Launched through the Levelling up and Regeneration Bill (NPS)
- A 'light touch' Neighbourhood Plan
- To encourage take up in Localism
- Little information on NPS (currently)
- Parish Priority Statements (SDNPA approach)









What are they.....

- Not mandatory, an option for communities to engage in LPR
- They are simpler than NDP or NDP review, less resources required for parishes and SDNPA
- They will inform the development plan preparation (allocations, designations and policies)
- Evidence to support LPR, CIL, Section 106, SCF other funding bids
- Similar to Parish Plan (weight / influence may change)
- <u>Do not</u> form part of the Development Plan







The vision for the future	<ul> <li>Summarise the principal needs and prevailing views</li> </ul>
Development and management of land	The format and content follows the
Homes	approach set out in the LURB
Design	<ul> <li>Don't have to cover all topics (feedback so far)</li> </ul>
The natural environment	Underpinned by wider community
Jobs	engagement (Hubs for advice / Egs.)
Public spaces	Considered by Committee
	<ul> <li>Published (not adopted or endorsed)</li> </ul>
Infrastructure	a Dalatianahin with NDDa
	<ul> <li>Relationship with NDPs</li> </ul>

#### Some ideas



#### The vision for the future...

Vision

- To connect Larch Copse and New Larch Copse to form a new wildlife corridor linking to the vast SSSi which sits outside the parish but in connected to Larch copse (in the next 5 years)
- To support young people to remain in the village a small affordable housing development, will provide homes for local people and improve the active travel links around the village (in the next 5 years)
- The bowls club has moved and there is now a small car park in its place which provides visitor parking and some overflow car parking during village events, it could also serve the school (10 years, although if this can be done as part of the housing development that would be great)



#### Some ideas



Development and management of land	
Information required	Response
What type and level of development would you like to see in the parish?	<ul> <li>A small development of 5-10 affordable homes.</li> <li>Affordable homes to be a mix of social rent and shared ownership.</li> <li>We would like to see these homes include opportunity for office space to ensure home working is a possibility</li> <li>We have a small parcel of green space adjacent to the existing affordable housing development we would like to develop a district heating system here to provide heat to the affordable homes</li> </ul>
Are there any areas of the Parish you would like to see developed?	<ul> <li>Any development should be immediately adjacent to the Settlement Boundary.</li> <li>We feel the most appropriate location would be the south west of the existing village where new homes would be close to the school, shop and pub (see map)</li> </ul>



#### Some ideas



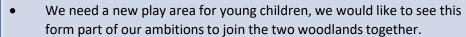
### **Public spaces**

**Information Required** 

Response

Public Open Space, Public realm, Pocket Parks

We want you to identify important spaces and what you'd like to do with them. There is more in the next slide about how parishes can improve their open spaces for people and nature



We also need to move the current bowls green as it is on the wrong side
of the village, it would be better on the East of the Village where the
views are breath-taking, then the existing site could be reused for new
homes or other development as its close to facilities





### **Timing**



The vision for the future	<ul> <li>Invitation to prepare PPS sent out early February</li> </ul>
Development and management of land  Homes	<ul> <li>Parish Workshops to answer questions clarify key points (parish to parish)</li> <li>PPS to be complete and returned to</li> </ul>
Design	SDNPA by October 2023
The natural environment	<ul> <li>Community Engagement is key (weight)</li> </ul>
Jobs	<ul> <li>Sign off by Town / Parish Council</li> </ul>
Public spaces	
Infrastructure	<ul> <li>SDNPA consider PPS in preparation of Regulation 18 Local Plan</li> </ul>



### Greenville example



I.Your Details	
Information Required	Response
Contact name	Mr P Councillor
Town or Parish Council	Greenville Parish Council
	The Castle
	On the Hill
Main contact address	Greenville
	Homeshire
Main contact telephone number	
Main contact email	p.councillor@parish.gov.uk

